∱ 14 km

CĒSIS - ĒRGĻU CLIFFS - JĀŅMUIŽA



Ērgļu (Ērģeļu) Cliffs

- Description. Suitable for travellers interested not only in the towns, but also in magnificent landscapes and one of the most monolith sandstone cliff walls in the Baltics — the Ērgļu (Ērģeļu) Cliffs. Destinations are easily linked with public transportation.
- Best time to go. April–October. Also during the time the leaves turn yellow and red in autumn.
- Route. Cēsis Railway Station Raunas iela – Lenču Street – Pieškalni – Ērgļu (Ērģeļu) Cliffs – Rāmnieki – Jāņmuiža.
- **Distance.** ~ 14 km.
- **Duration.** Including sightseeing full day of hiking. By bicycle 3 hours.
- **Difficulty level.** Easy.

- Road pavement. Asphalt, gravel road, forest paths (in the vicinity of Ērgļu (Ērģeļu) Cliffs).
- Starting point. 57.31287, 25.28204 Cēsis Railway Station. Next to it there is the Bus Station.

Destination. 57.34544, 25.34048

- Jāņmuiža Railway Station.
- **Way marking.** None on site.
- **Distance to Riga.** 90 km.
- Getting there and away. Linear route with railway stations at the starting point and destination.
 - Public transportation. Cēsis is easily accessible by regional bus and the Riga–Valga railway line. A local bus runs from the centre of Cēsis to Ērgļu (Ērģeļu) Cliffs 2-3 times per day, thus one section can be made by bus.



1aijs Park

- Photo: Baltic Pictures
- Worth knowing! Check the timetable in advance! Take care (both hikers and paddlers) while watching at the cliffs. Observe traffic rules while on the road and in the towns. Watch your feet and keep an eye on the cliff, since the rocks are unstable and may fall down! Respect the placed information signs! Walking outdoors is at one's own risk. Emergency services: 112.
- Recommendation. The route can be started from any other point, e.g., Cēsis Tourism Information Centre.

Enter Gauja mobile application





GooglePlay

AppStore

SERVICE

i | Cēsis Tourism Information Centre

Cēsis, Baznīcas Square 1, +371 28318318, info@cesis.lv, www.visit.cesis.lv

🛏 🔏 | Leisure park & camping "Ozolkalns"

"Saulkrasti", Drabeši rural territory, Amata Municipality, +371 26400200, info@ozolkalns.lv, www.ozolkalns.lv

🛏 🔏 | Ungurmuiža Manor

Pārgaujas county, Ungurmuiža, Raiskuma rural territory, +371 22007332, www.ungurmuiza.lv, info@ungurmuiza.lv

Camping "Apalkalns"

Raiskums rural territory, Pārgauja Municipality, +371 29448188, apalkalns@inbox.lv, www.apalkalns.lv

🕉 | Cēsis Inside

Sigita Klētniece – certified tour guide, pure nature lover +371 29109965, cesisinside@gmail.com, www.facebook.com/cesisinside, www.cesisinside.lv

H Hotel "Tigra", Priekuļi, Eduarda Veidenbauma street 2, +371 64174040, info@hoteltigra.lv, www.hoteltigra.lv

III | Guest House "Liepas muiža" (Lindenhoff) Priekuļu nov., Liepas pag., Liepas muiža, +371 28490600, booking@liepasmuiza.lv

11 I.E. Vanadziņš North Restaurant Rīgas street 15, Cēsis, +371 24771771 https://he-vanadzins-ziemelu-restorans.business.site/



SIGHTSEEING OBJECTS

• 1 | Maija Park 57.31446, 25.27397

The former Aleksis Park. The park was established in the 19th century, considering the trends at that time — romantic castle ruins. According to information, the linden trees in the park have been planted by the grandfather of the poet and translator Eduards Veidenbaums — Mr Kārlis Veidenbaums, the gardener of Cēsis Castle Manor. Since 2005, the pride of the park pond is the **black swan** couple, who love living here and rejoice the visitors with some baby swans from time to time. The swans live in a fenced area. There is a playground for children in the park, and a skate-park nearby. Close to the pond, there is a sculpture "Cīņa ar kentauru" (Fighting the Centaur).

2 | Cēsis Castle Park 57.31446, 25.26943

Creation of the park dates back to 1832–1833. The typical terrain and real (not artificial, like it has been the case in some parks in Europe) castle ruins was the reason to pick this particular spot. The park was established as a place for relaxation for C. G. von Sievers family (1772–1856), owner of the castle manor. Since 1917, the park is open to the wider audience. Mute swan pair is often seen in the pond of Cēsis Castle Park. At spring the steep slopes are covered with white anemones.

🗣 3 | Cesis Castle Complex

Cesis Castle Complex includes the 18 m high Mound Riekstu, where in 11th to 13th century the wooden castle by the Wendi stood. The complex also includes the Cesis Castle built at early 13th century. The Cesis Castle was the residence of order masters, and it was also among the most powerful order fortifications in the territory of the modern Baltic States, which can be reached by a long cascade of stairs. Next to it is the Cesis New Castle built in 1777 instead of the portal fortification. The building accommodates Cesis History and Art Museum, while the auxiliary building accommodates the Visitor Centre of the Castle.

🗣 4 | Mound Dziesmu

Right slope of the River Siļķupīte ravine between Lenču and Gaujaslīču Streets, where in honour of the hundredth anniversary of the Song Festival oaks were planted and a memorial stone was placed. From top of the mound there is a nice view over the town Cēsis.

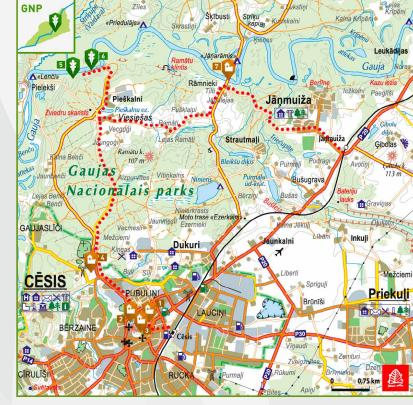
🕴 5 | Primeval Valley of the River Gauja

One of the most impressive Baltic terrain forms, which accommodates Gauja National Park to protect and preserve it. Near Sigulda the primeval valley reaches its maximum depth — 85 m (and is around 1 km wide), while near Cēsis it is around 60 m deep and around 500 m wide. Sandstone outcrops, often called rocks by the locals, dating back to the Devonian Period are among the natural and landscape values and tourism sightseeing objects of the River Gauja and its tributaries. One of the most massive sandstone outcrops of Latvia is located very close to Cēsis — Ērģeļu Cliffs.

🔮 6 | Ērgļu (Ērģeļu) Cliffs 57.36058, 25.26032

Earlier called also Pieškalnu or Pieškaļu Rock. Approximately 7 km north of the centre of Cēsis. Ērgļu (Ērģeļu) Cliffs are the most monolith sandstone cliff wall in the Baltics: ~700 m long


Nature Conservation Agency maintaining most of infrastructure in Gauja NP. If you see something wrong, tell the Agency at +37164107230; +37167509545 or vidzeme@daba.gov.lv



(around 330 m is on the River Gauja), maximum height reaches 22 m. From the viewpoint of the cliffs, there is a spectacular view towards the north and west of the primeval valley of the River Gauja. The name of the cliffs stems from the echo which is said to have sounded like organ (ērģeles means organ in Latvian).


👻 7 | Rāmnieku Bridge 57.35700, 25.30206

To be precise — two bridges. One for motorized traffic, while the other for cyclists and pedestrians. Crosses the River Gauja in the former place of ferry crossing. Further towards Valmiera between the road and the river, there is a picnic and tenting place for water tourists.



Ērgļu (Ērģeļu) Cliffs





he material was created within the Cluster Program project 3.2.1.1/16/A/009